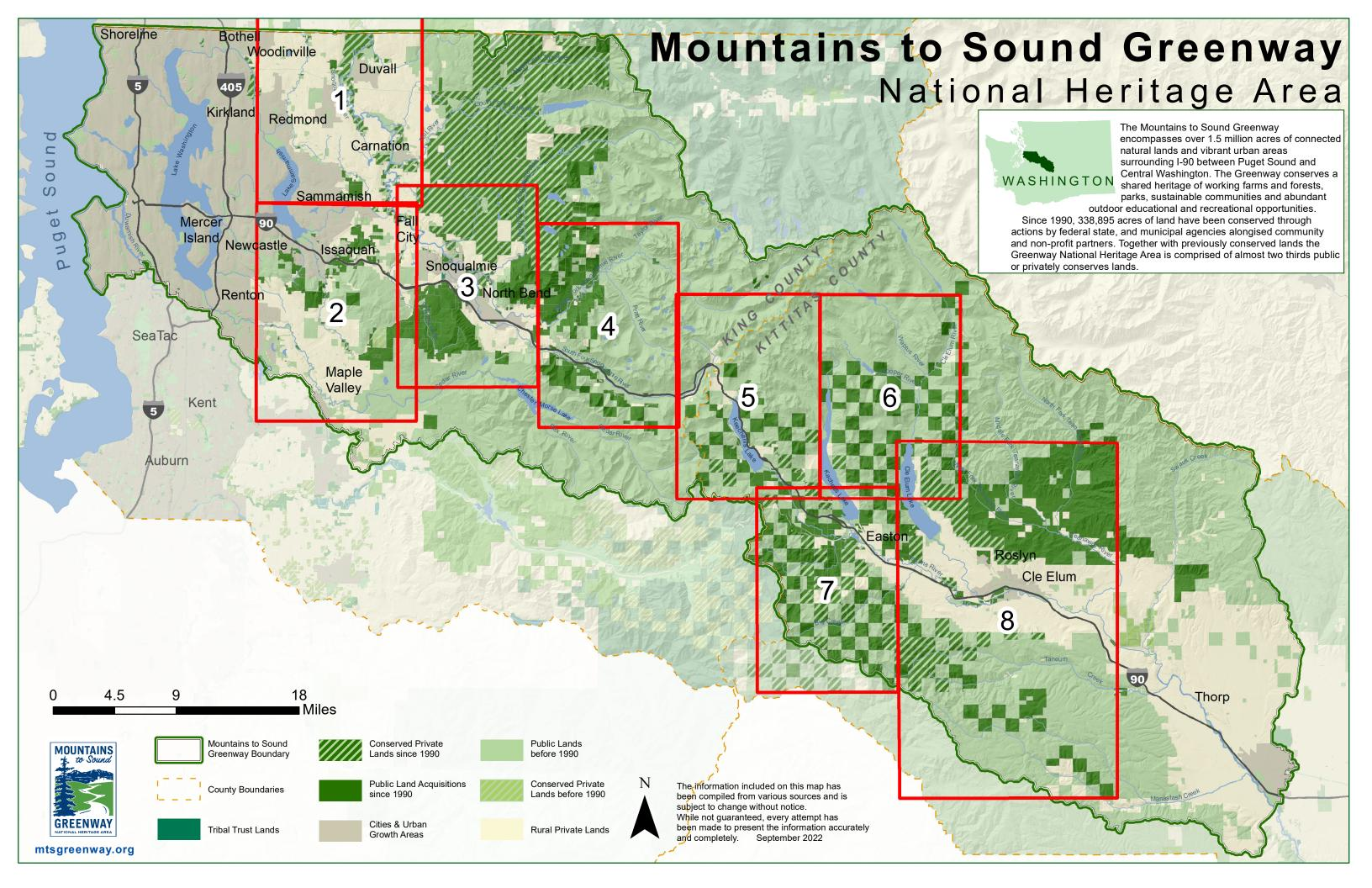


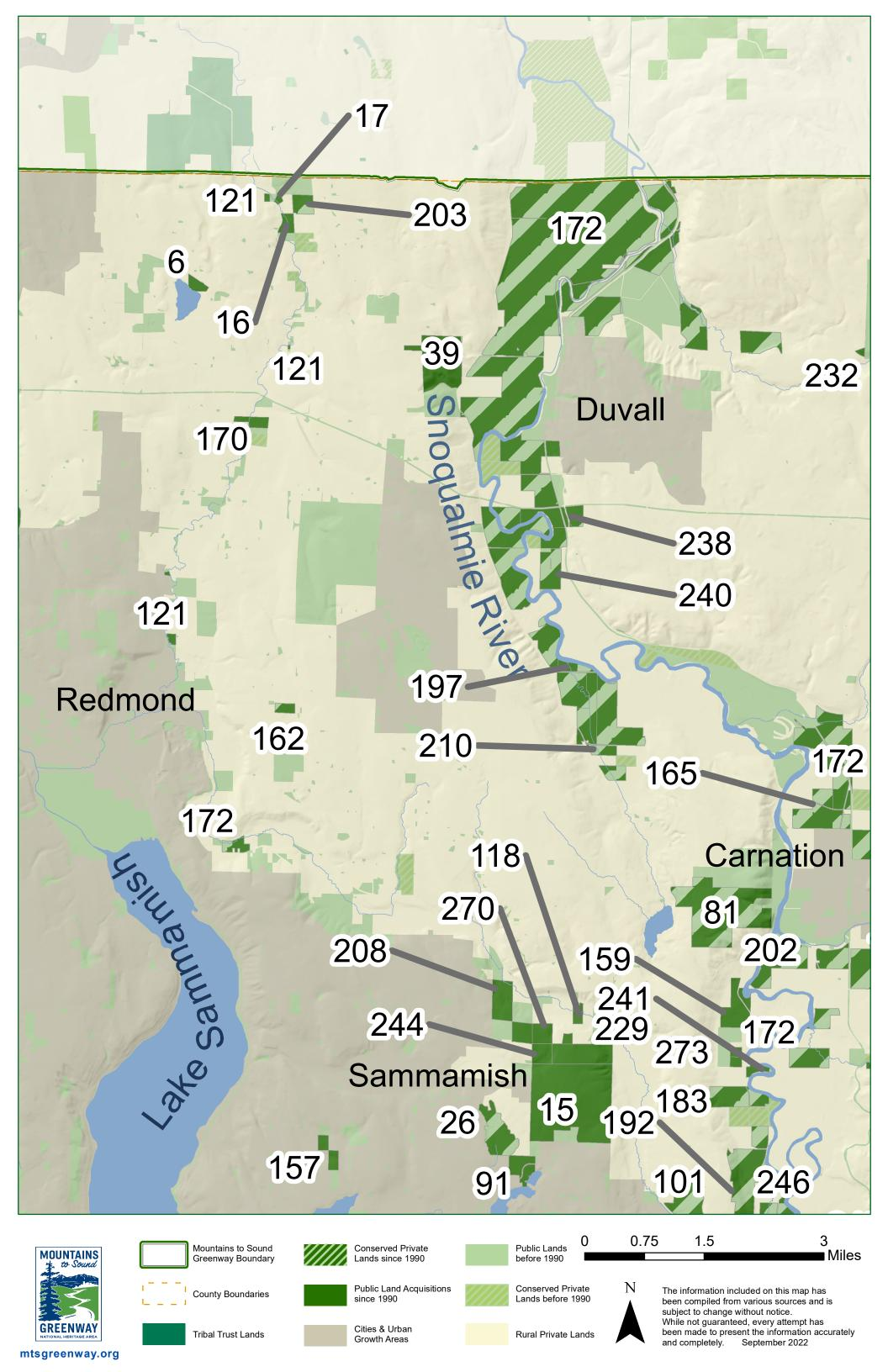
Mountains to Sound Greenway National Heritage Area

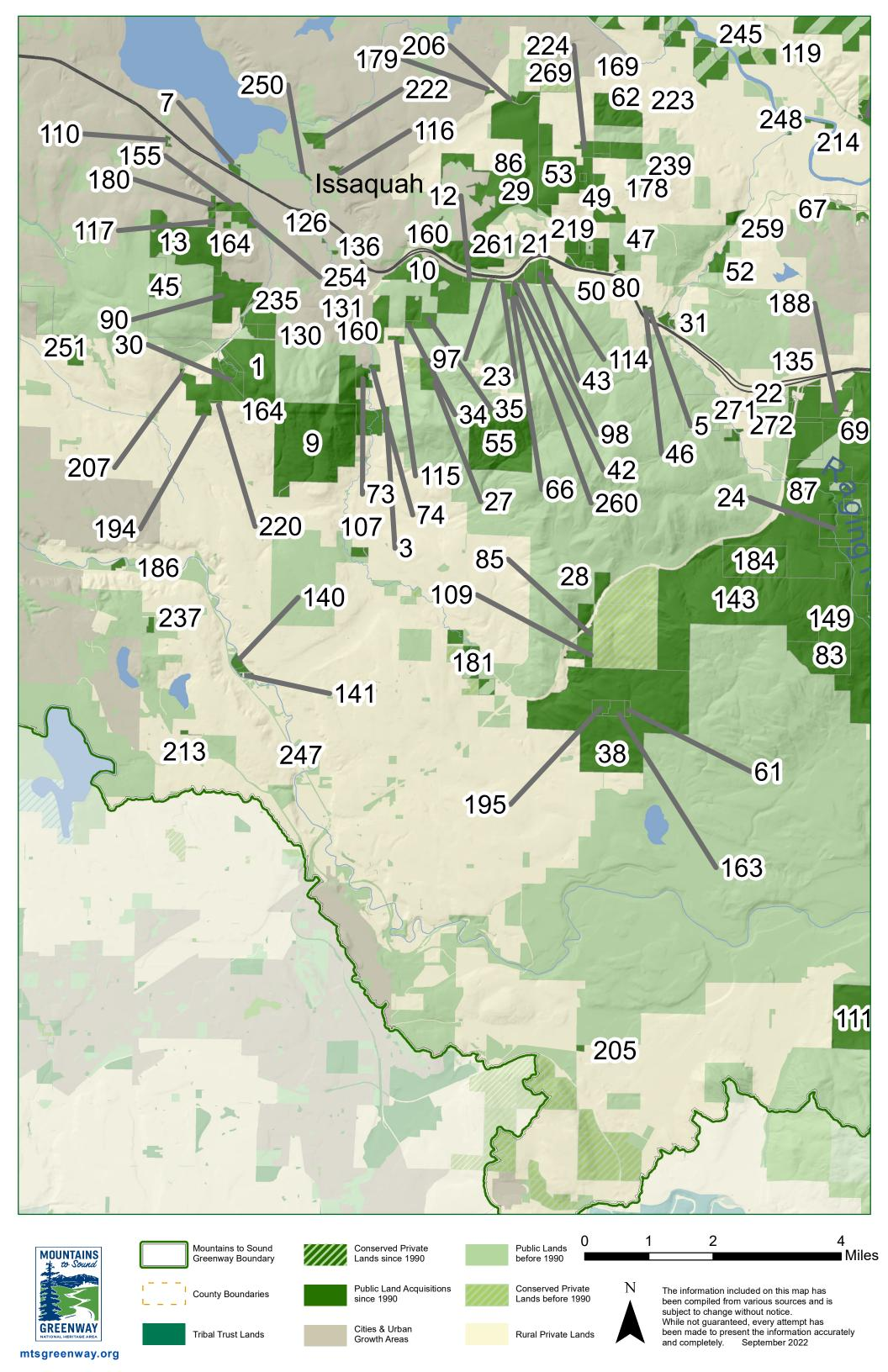
"In 1990, 80 people marched from Snoqualmie Pass to Puget Sound – they called for the public protection of the natural beauty of the I-90 corridor. Since then collaborative efforts by many co-authors have created, and continue to build, a connected Greenway landscape across the Cascades from Ellensburg in Central Washington to the shores of Puget Sound in Seattle. The Mountains to Sound Greenway is a national success story. Greenway partners have worked together for over three decades to achieve a vision of accessible natural areas, livable communities, productive working lands, and incomparable scenic beauty. If we sustain a commitment to ongoing protection and maintenance, this historic landscape can help define a treasured quality of life in the region for generations to come."

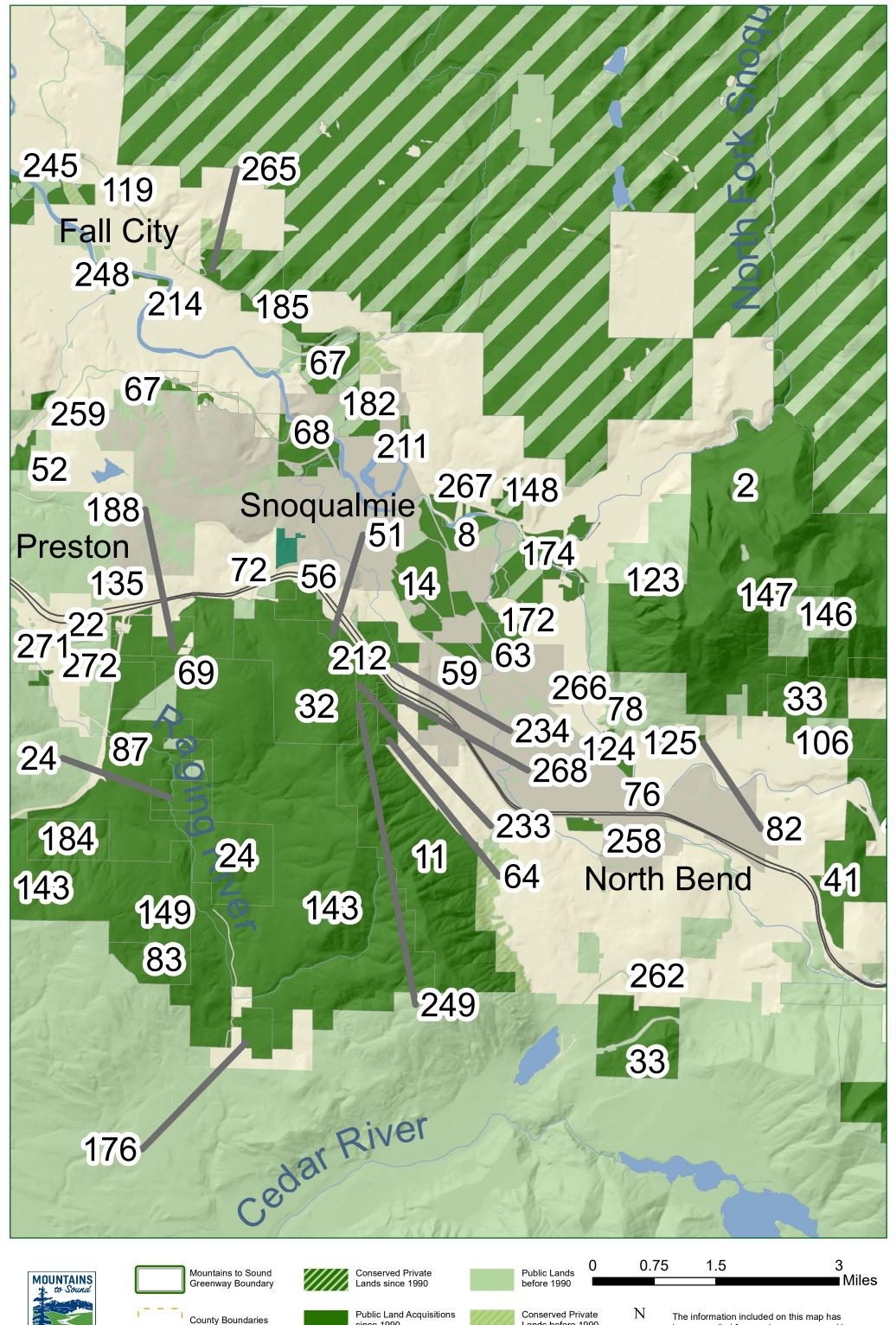
-- Excerpt from a 2012 foreword by Greenway Trust founder Jim Ellis









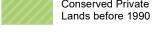






Growth Areas

Tribal Trust Lands



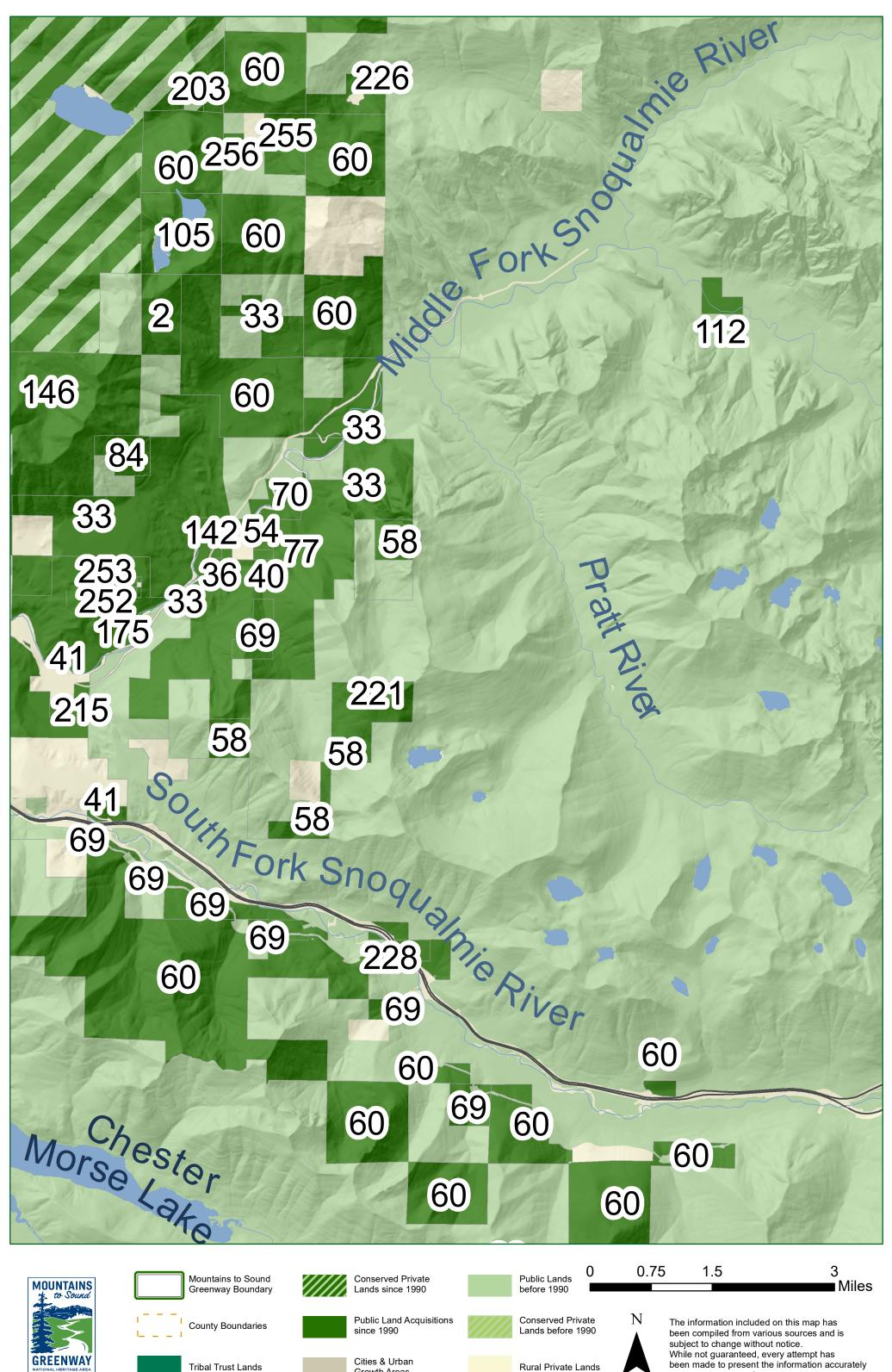
Rural Private Lands



The information included on this map has been compiled from various sources and is subject to change without notice.

While not guaranteed, every attempt has been made to present the information accurately and completely.

September 2022



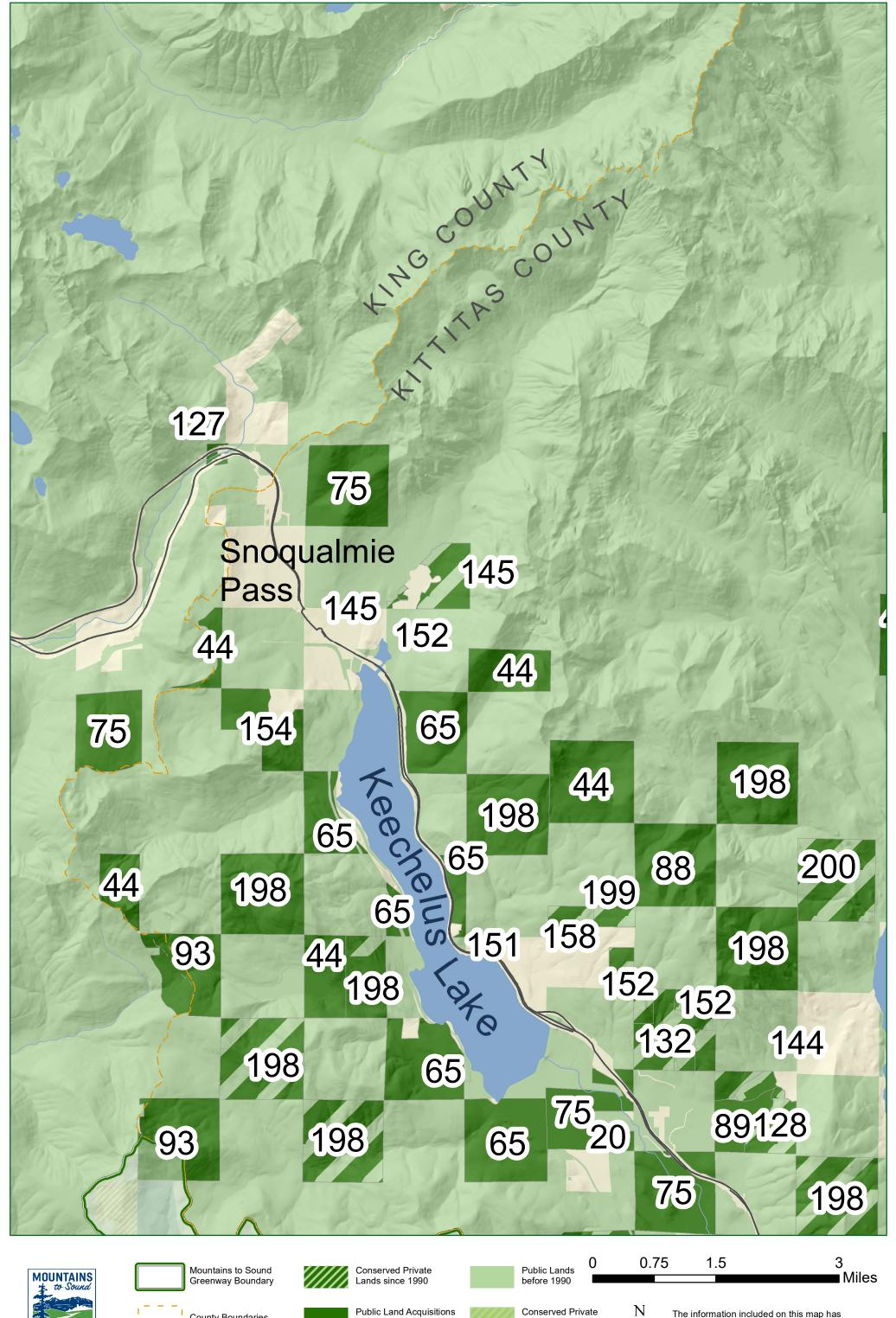
mtsgreenway.org



Growth Areas



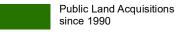
been made to present the information accurately and completely. September 2022



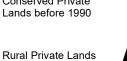


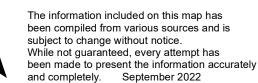


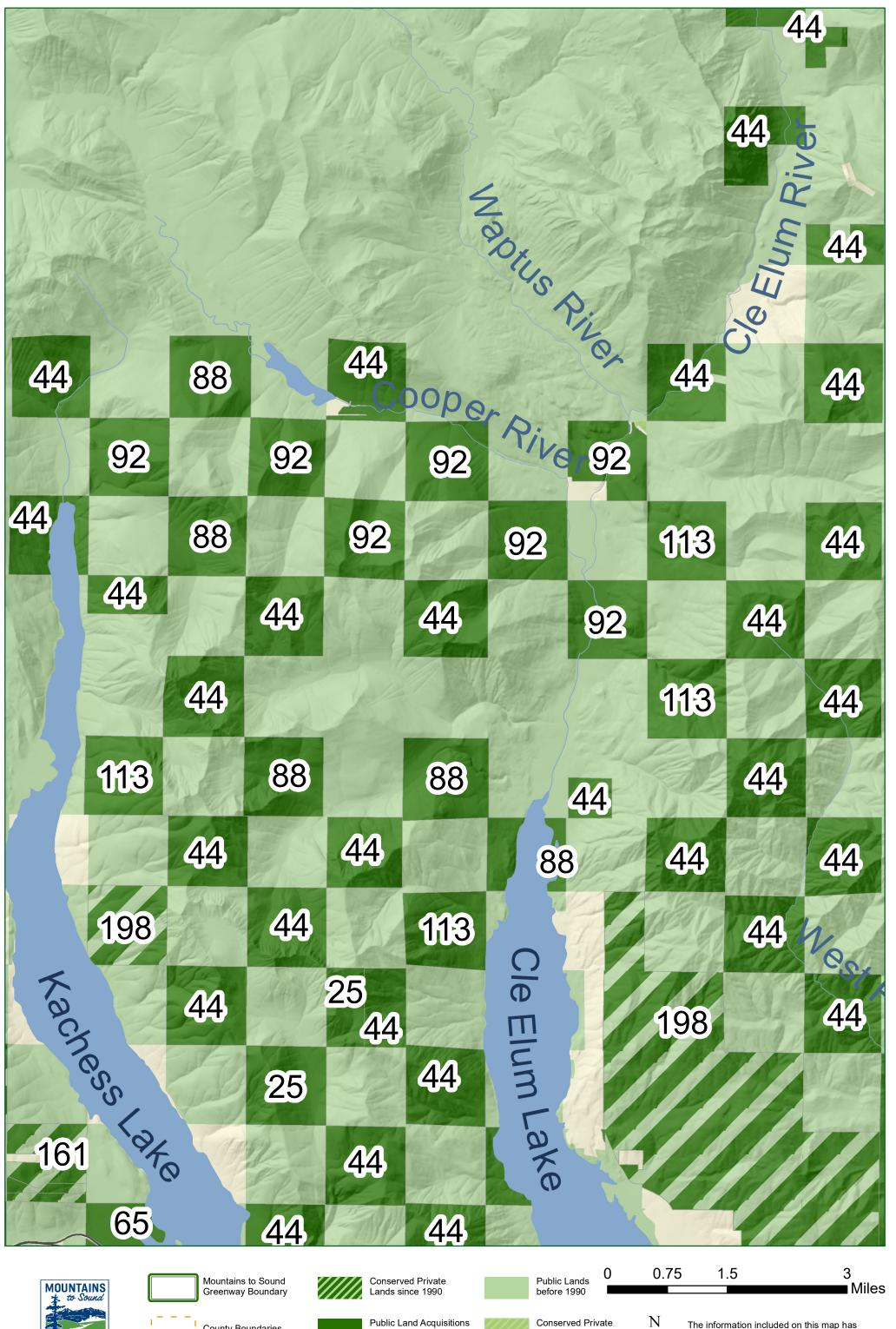








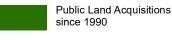












Cities & Urban

Growth Areas

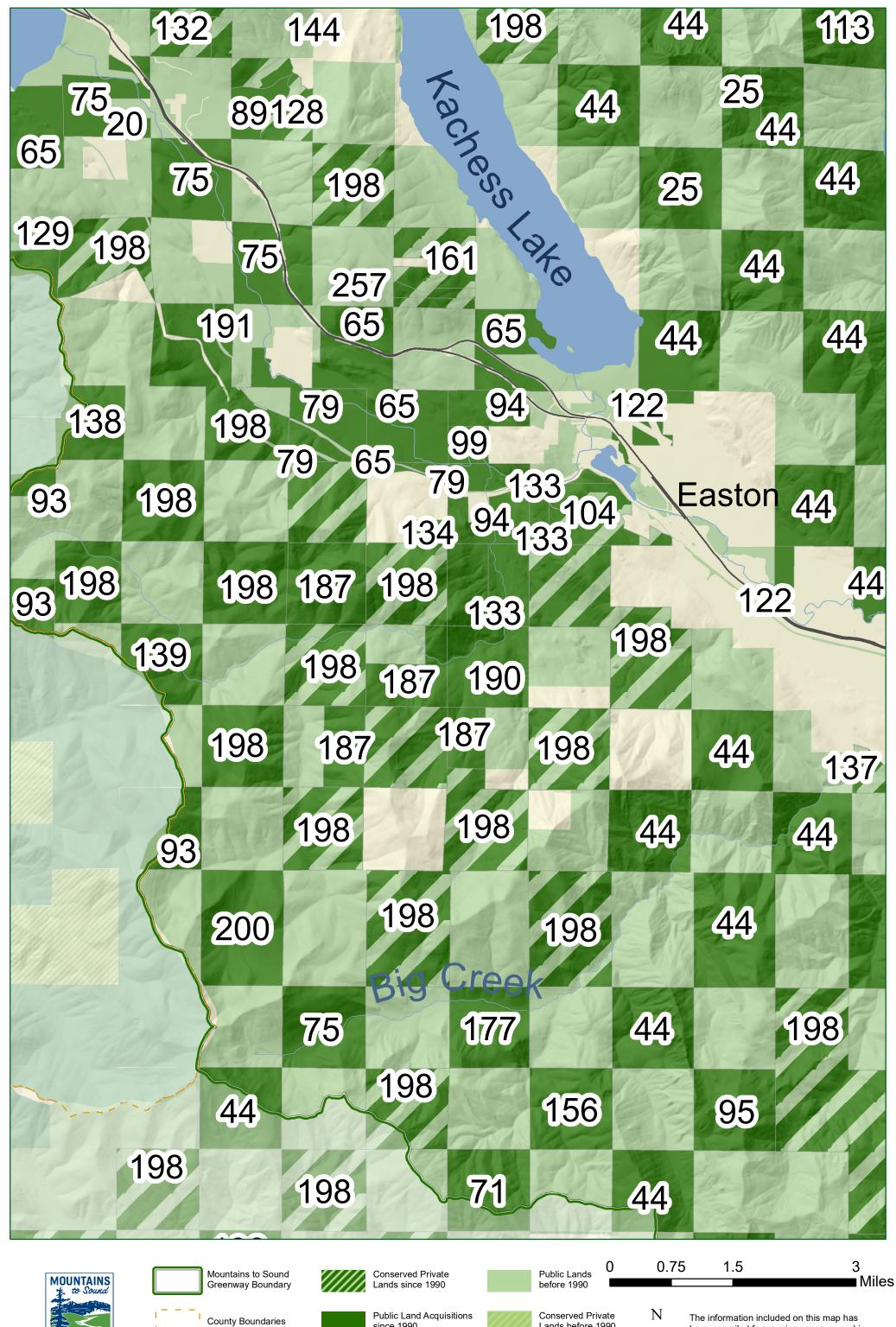


Lands before 1990

Rural Private Lands



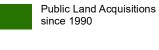
The information included on this map has been compiled from various sources and is subject to change without notice. While not guaranteed, every attempt has been made to present the information accurately and completely. September 2022











Cities & Urban

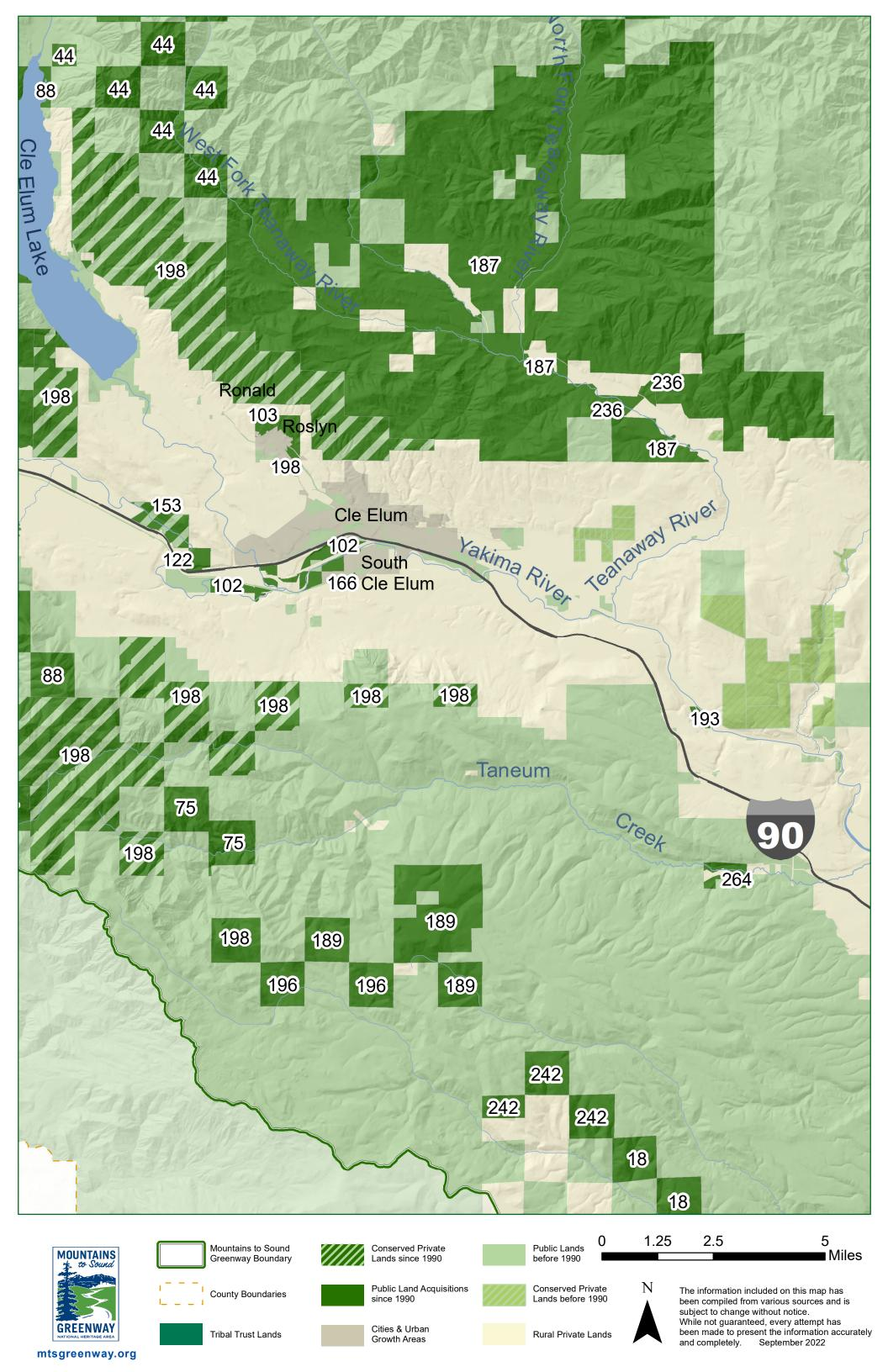
Growth Areas



Rural Private Lands



been compiled from various sources and is subject to change without notice. While not guaranteed, every attempt has been made to present the information accurately and completely. September 2022



Map num	Acquisition Year	PIN	Acquisition Date	Name	Acquired Acres	Conserved Acres	Publi Cost	Description
1	1990	523069028	12/1/1992	West Squak Mtn acquisitions	464.000		\$4,550,000	King County acquisitions using 1989 Open Space bond.
2	1991	3024099001	6/6/1991	Mt. Si addition	6060.000		\$12,319,000	DNR exhange with Weyerhaeuser and state appropriation. 40 acres in 1993; additional 20 acres in 1998
3	1991	1023069005	2/6/1992	Squak-Tiger Corridor	260.000		\$1,500,000	King County acquisitions using 1989 Open Space bond.
4	1992	4164100171	9/1/1991	Swamp Creek	100.000		\$2,327,499	King County purchased 9 parcels along the Samammish River at the confluence of Swamp Creek with a WWRP - Urban Wildlife grant of \$645,333. The City of Kenmore purchased in 2009.
5	1992	3224079051	6/10/1992	Preston School Site	3.000		\$136,000	King County acquisition using King County (\$120k) and Preston community (\$15k) funds.
6	1992	726069042	4/3/1992	Cottage Lake Park	21.000		\$1,797,000	King County purchased a private park on the north shore of Cottage lake to secure public access with the help of TPL, \$75,000 from Aquatic Lands Enhancement, and \$500,000 from LWCF
7	1992	2024069070	7/2/1992	Greenwoods Property - Sammamish Lake	19.000		\$2,607,700	King County acquisition of the last remaining undeveloped parcel in private ownership on the south shore of Lake Sammamish. With \$200,000 from RCO - Aquatic Lands Enhancement Act funding. Purchased by the City of Issaquah in 2007.
8	1993	3224089003	4/27/1992	Three Forks Natural Area	418.000		\$1,750,000	King County 1993 CFT and REET
9	1993	1623069001	1/10/1994	Squak Mtn St Pk Ph 1 expansion (section 9)	990.000		\$4,000,000	Washington State Parks using WWRP grant via Trust for Public Land
10	1993	2724069043	n/a	Tradition Plateau NRCA designation	450.000		\$0	City of Issaquah council designated as Conservation Area
11	1993	2023089018	n/a	Rattlesnake Scenic Mgt Area	1800.000		\$4,500,000	King County (\$2M 1993 CFT) and DNR (\$2.5M legislative appropriation) via TPL
12	1994	2524069037	10/17/1994	Tibbott parcel at High Point	18.000		\$1,500,000	City of Issaquah acquisition (1993 CFT)
13	1994	2924069150	11/15/1993	Cougar Mtn Park Additions	442.000		\$6,200,000	King County Park System acquisition using 1989 bond and 1993 CFT
14	1994	423089024	1/27/1994	Meadowbrook Farm	460.000		\$3,600,000	King County acquisition using 1989 bond, 1993 CFT (\$3.35 M), and ISTEA Enhancements (\$250k) via Trust for Public Lands
15	1994	3625069001	7/20/1993	Soaring Eagle Park (Section 36 Park)	640.000		\$8,000,000	King County acquisition using 1993 bond, 1 CFT (\$REET, wit and REET, with , and ISTEA Enhancements (\$250k) via Trust for Public Lands
16	1994	526069021	7/21/1994	Paradise Lake Natural Area	26.000		\$179,000	Trust for Public Land acquired 26 acres on Bear Creek near Paradise Lake.
17	1994	6626300031	11/23/1994	Paradise Lake Natural Area	5.000		\$72,000	Trust for Public Land assisted in coservation of 5 acres on Bear Creek at Paradise Lake
18	1994	671436	2/1/1994	East Slope Inholdings	1278.500		\$2,336,100	WDFW purchased sections 3 & 11 in 1994 with WWRP- Critical Habitats grant, transferred ownership to DNR in 2011
19	1995			Squak Mtn St Pk Ph 2 expansion (section 9)				WA State Parks acquired using WWRP grant via Trust for Public Land
20	1995	10697	7/1/1995	Crystal Springs SnoPark	80.000		\$118,340	WA State Parks acquired with WWRP grant
21	1995	2524069016	5/1/1995	Overbeck	40.000		\$420,000	DNR aquired with WWRP grant (\$125k), and ISTEA Enhancements (\$295k) via Trust for Public Land
22	1995	223079011	5/2/1995	Lind	130.000		\$1,200,000	USFS acquired using fee purchase with Forestry Legacy funds via Trust for Public Land
23	1995	3624069019	11/1/1995	Workman	20.000		\$0	DNR acquired by donation of the Workman family for the Greenway
24	1995	1423079013	12/17/1996	Biosolids parcels in Raging basin	720.000		\$0	DNR acquired through the Biosolids Forestry Program
25	1995	266835	3/1/1995	Silver Creek parcels	960.000		\$3,100,000	USFS aquired using LWCF funding

Map num	Acquisition Year	PIN	Acquisition Date	Name	Acquired Acres	Conserved Acres	Publi Cost	Description
26	1995	224069193	12/29/1995	Hazel Wolf Wetlands Preserve	116.000			Purchased by Forterra to conserve pristine wetland habitat; later enhanced with public trails and viewing platform.
27	1996	223069008	1/2/1996	Group One Expert on Tiger	80.000		\$540,000	DNR acquired using WWRP grant
28	1996-1998	3023079020	6/19/1996	South Tiger (Lou, Yuan, Hefly)	102.000		\$267,000	DNR acquired through Trust Land Replacement
29	1997	2324069125	10/2/1997	Grand Ridge Park	1200.000		\$0	King County acquired via 4:1 program agreement with Port Blakely Communities
30	1997	523069001	4/30/1997	Sunset Quarry	70.000		\$880,000	King County acquired with 1989 Open Space Bond and 1993 CFT
31	1997	3324079011	12/23/1997	Preston Mill	22.000		\$1,300,000	King County acquired with (\$2.05 M) and ISTEA Enhancements (\$250k) via Trust for Public Land
32	1997	623089028	4/4/1997	Rattlesnake addition	1100.000		\$7,500,000	Purchased in 3 phases between 1995-1997; USFS purchased easement (\$3.86 M Forest Legacy); King County fee (\$3.64 M as part of the Biosolids Forestry Program) via Trust for Public Land
33	1997	3523089027		Champion Exchange	6720.000		\$0	DNR land exchange with Champion
34	1997	3524069029	10/14/1996	Yerg on Tiger	10.000		\$75,500	DNR acquisition with WWRP grant
35	1997	3524069021	2/21/1997	Schroeder on Tiger	49.000		\$653,000	DNR acquisition with WWRP grant
36	1997	1023099017	12/9/1996	Middle Fork Waterways 2000	100.000		\$825,000	King County acquired with Waterways 2000 funding
37	1997	3424129019	5/1/1997	Hardscrabble (Midfork)	280.000		\$280,000	Forterra acquired with donation from Pearl Jam and Soundgarden
38	1997-2001	3223079021	10/6/1997	Taylor Mountain Forest	1732.000		\$13,500,000	King County acquired using King County funds (\$9.8 M), REET (\$0.9 M), and Forest Legacy funds (\$2.7 M)
39	1997	1526069122	8/15/1997	Ring Hill Forest	230.000		\$2,140,000	TPL assisted in the purchase of 12 acres to create Ring Hill Forest
40	1998	1123099029	6/15/1998	Middle Fork - Smith	26.000		\$202,000	Two parcels purchased by King County to be added to the Middle Fork Snoqualmie Natural Area (includes riverfront property)
41	1998	1623099011	12/29/1999	Grouse Ridge/Middle Fork	1716.000		\$3,940,000	King County acquired using Biosolids Forestry Program (\$2.35 M), Forest Legacy (\$1.41 M), Paul G. Allen Forest Protection Foundation gift (\$1.73 M via Trust for Public Land), and Weyerhaeuser donation (255 acres)
42	1998-2003	3281300345	6/18/1998	High Point trailhead additions-Tiger Mtn.	6.530		\$535,000	DNR acquired collection of parcels using WWRP grant
43	1998	3024079101	9/11/1998	Sisters on Tiger	32.000		\$250,000	DNR acquired using WWRP grant
44	1999	305434	12/1/1999	I-90 Land exchange	31900.000		\$4,300,000	USFS land exchange with Plum Creek Timber plus \$4.3 M cash equalization from LWCF funds for the Greenway (6,000 acres of USFS land transferred to Plumb Creek, including 4 parcels in Kittitas County)
45	1999	3124069003	1/13/1999	Cougar Mtn. Claypit	120.000		\$789,000	King County Park System acquisition using 1993 CFT
46	1999	3224079034	12/17/2001	Preston Ballfields	12.000		\$2,100,000	King County acquisition using REET
47	1999	2924079009	2/16/1999	Preston Parcel B	22.000		\$1,700,000	King County acquisition using 1993 CFT and REET
48	1999		12/6/1999	Olympic Sculpture Park				Trust for Public Land acquisition used to create Seattle Art Museum's Olympic Sculpture Park
49	2000	2024079075	10/31/2000	Mitchell Hill Partnership	110.000		\$1,370,000	King County acquisition using county funds (\$380k) and Forest Legacy funds (\$990k)
50	2000	2924079028	12/20/2000	Preston Edge properties	160.000		\$2,850,000	King County acquisition using county funds (\$475k), Forest Legacy (\$1.9 M), TEA-21 (\$480k) via Trust for Public Land
51	2000	623089024	12/8/2000	WRECO at Snoqualmie Point	37.000		\$850,000	USFS acquisition using LWCF funding via Trust for Public Land
52	2000	2724079028	9/22/2000	Leong	53.000		\$900,000	King County acquisition using Forest Legacy (\$670k) and King County salmon funds (\$230k)

Map num	Acquisition Year	PIN	Acquisition Date	Name	Acquired Acres	Conserved Acres	Publi Cost	Description
53	2000	1924079077	3/24/2000	Hooker Childrens Trust	313.000		\$250,000	King County transfer of Development Credits plus fee interest (\$250k)
54	2000	112309-9027	5/4/2000	Middle Fork - Ritthaler	14.000		\$120,000	Two parcels purchased by King County to be added to the Middle Fork Snoqualmie Natural Area (includes riverfront property)
55	2000	1223069012	6/23/2000	Talmo (Section 12) Tiger Mountain	640.000		\$3,300,000	DNR Trust land Replacement
56	2000	623089007	1/25/2000	Snoqualmie Point	130.000		\$8,900,000	USFS acquisition using LWCF funding via Trust for Public Land
57	2000	285434	1/5/2001	TCCP donation	640.000		\$0	USFS acquisition from donation via TCCP
58	1998-2001	2223099015	3/26/2001	Midfork/Granite	940.000		\$1,050,000	USFS acquisition using LWCF funding via Forterra
59	2001	423089014	7/13/2001	parcels Tollgate Farm phase 2	50.000		\$6,150,000	City of North Bend and King County using King County General Fund, bonds, a sewer utility surcharge, and conservation grants from North Bend via Trust for Public Land
60	2001	1522109006	3/4/1998	Huckleberry exchange	15457.000		\$6,000,000	USFS land exchange with Weyerhaeuser plus \$6 M cash equalization payment from LWCF funds for the Greenway. Entire exchange was for 30,250 acres, but 14,796 are outside the Greenway boundary
61	2001	3223079014	8/23/2001	Temcov	13.000		\$150,000	King County acquisition using CFT and Salmon Recovery Funding Board
62	2001	1724079057	9/21/2001	Plum Ck exchange on Mitchell Hill	260.000		\$7,754,700	DNR exchange approved by Board of Natural Resources
63	2001	423089017	7/13/2001	Tollgate Farm phase 1	330.000		\$2,065,000	King County acquisition using King County General Fund and private donations (\$1 M) via Trust for Public Land
64	2001	823089010	5/30/2001	Kimball Creek	80.000		\$1,050,000	DNR and King County acquisition using Forest Legacy funds (\$954k) and King County funds (\$196k) via Trust for Public Land
65	2001			Keechelus parcels	3790.000		\$7,400,000	USFS acquisition using LWCF funding via Trust for Public Land
66	2001	3624069002	9/24/2001	Baribo	20.000		\$338,000	DNR acquisition with WWRP grant
67	2001	2324079101		Snoqualmie Valley and Raging River conservation easements - Snoqualmie Preservation Initiative	3450.000		\$0	Snoqualmie Preservation Initiative acquisition from donation by Weyerhaeuser Real Estate Company for Phase 2 of the Snoqualmie Ridge Development via Forterra
68	2001	3024089017	11/17/1997	Falls Crossing	240.000		\$1,650,000	City of Snoqualmie acquired using funds from the city (\$1.65 M) and Weyerhaeuser Real Estate Company (\$11.65)
69	2001	3423099015	4/25/2001	Manke inholdings	1025.000		\$5,164,000	USFS acquisition using LWCF and DNR exchange
70	2001	223099019	4/18/2001	Middle Fork River Oxbow	20.000		\$250,000	Riverfrong property conserved by Forterra with funding from King County Water and Land Resource Division, CFT (\$200k), King County Waterways 2000 (\$50k), and a gift from the Osberg Family Trust (\$8k)
71	2001	485334	12/28/2001	Jim Creek - TCCP Donation	640.000		\$0	USFS received donation from TCCP which purchased one square mile of Plum Creek Timber Co inholdings south of Cle Elum on Jim Creek (\$1.28 M); the section stradles Manastash Ridge with 380 acres of late successional forest. Included in a larger donation to the USFS which includes lands outside the Greenway boundary
72	2001	623089006	1/16/2001	Swenson	40.000		\$2,000,000	USFS acquisition using LWCF funding via Trust for Public Land
73	2001	323069021	12/19/2000	Schroeder on Squak	46.000		\$750,000	King County acquisition using Endnagered Species Act (ESA) funding
74	2001	323069051	12/27/2000	Nystrom	12.500		\$800,000	City of Issaquah Parks acquisition from Park Mitigation caused by the Talus Development
75	2001	1922119001	12/15/2000	I-90 Phase I	4712.000		\$8,650,000	USFS acquisition using LWCF via TCCP

Map num	Acquisition Year	PIN	Acquisition Date	Name	Acquired Acres	Conserved Acres	Publi Cost	Description
76	2002	1423089011	1/28/2003	Middle Fork - Dahlgren	40.000		\$1,250,000	King County Parks acquisition using King County Parks funding and IAC Grant
77	2002	112309-9025	11/25/2002	Middle Fork - Beach	21.000		\$102,000	King County acquisition
78	2002	1123089054	4/15/2002	Chicklero Mt. Si	2.710		\$134,000	DNR acquisition of edge property on southwest section of Mt. Si
79	2002	348934	7/31/2002	Yakima River acquisitions	950.000		\$0	USFS, WA State Parks, and WDFW acquisition using private donations (\$2.9 M) to Cascades Conservation Partnership
80	2002	3024079015	7/18/2002	Preston Edge - Wickersham	7.000		\$341,000	King County Parks System acquisition using TEA-21 Enhancements funds via Trust for Public Land
81	2002	1725079064	7/31/2002	Ames Lake Tree Farm	443.000		\$2,800,000	King County purchased development & water rights as well as conservation easement
82	2002	1223089068	4/30/2002	Kniseley historic Mt. Si trailhead	26.000		\$355,000	DNR acquisition using WWRP funds; includes the southwest corner of NRCA preventing habitat fragmentation; property was historic trailhead for Mt. Si
83	2002	2623079014	9/10/2001	Trillium Raging River	350.000		\$725,000	Bonneville Power Administration acquisition using BPA's Internal Mitigation Fund via Trust for Public Lands
84	2002	423099001	2/4/2002	Smejkal Mt. Si	171.000		\$383,000	DNR acquisition using WWRP grant via Trust for Public Lands
85	2002	3023079022	12/15/2001	Taylor Mountain additions	77.000		\$465,000	King County acquisition using Salmon Recovery Funding Board funds
86	2002	2424069002	11/19/2003	Port Blakely near Grand Ridge	40.000		\$0	King County Parks System transfer of clearing rights
87	2002	1423079018	12/20/2002	Raging River forestland - Snoqualmie Preservation Initiative	1352.000		\$1,200,000	King County acquisition using Snoqualmie Preservation Initiative conservation easment; fee purchased through Biosolids Forestry Program via Forterra
88	2002	235434	3/25/2002	I-90 Phase II	3911.000		\$3,930,000	USFS acquisition using LWCF through TCCP
89	2002	335636	7/8/2002	Bureau of Reclamation	222.000		\$666,000	Bureau of Reclamation acquisition for mitigation of the Keechelus Dam
90	2002	3224069002	5/1/2002	Talus Open Space	250.000		\$0	City of Issaquah and Greenay worked together withd eveloper to conserve open space around clustered development
91	2002	224069004	1/12/2002	Beaver Lake Natural Area Preserve	57.000		\$2,986,293	The City of Sammamish conserved land on the north shore of Beaver Creek using WWRP - Urban Wildlife grant
92	2003	448935		I-90 Phase III	4421.000		\$4,070,000	USFS aquired using LWCF funding via TCCP
93	2003	1721119001	5/16/2003	Pacific Crest Trail	1700.000		\$3,700,000	USFS aquired using LWCF funding via TCCP; 1,700 acres are within the Greenway in Kittitas County, total acquisition is 4,700 acres
94	2003	13575	6/27/2003	Cabin Creek	242.700		\$1,220,794	WDFW and WA State Parks purchased lands around Iron Horse State Park with a USFWS Section 6 Grant via Trust for Public Land and TCCP
95	2003	405334	3/28/2003	TCCP donation	640.000		\$0	USFS received donation from TCCP of full section of Plum Creek land
96	2003	424059003	8/25/2003	McTavish	21.000		\$1,550,000	City of Bellevue funds via Trust for Public Land
97	2003	2524069033	2/20/2003	Tiger Mtn - High Point: Swezey	6.000		\$300,000	DNR acquisition using WWRP
98	2003	3281300355	6/13/2003	Tiger Mtn - High Point: Temcov	9.000		\$440,000	DNR acquisition using WWRP
99	2003	148834	8/14/2003	Yakima River acquisition	200.000		\$417,000	WDFW conserved 200 acres surrounding the Yakima River upstream of Easton using USFWS Section 6 grant.
100	2003	537934	2/27/2003	Yakima River Access At Thorp	6.000		\$53,670	WDFW acquired with a WWRP - Water Access grant; includes land for a public access point near the Thorp Highway crossing of the Yakima River
101	2003	98300310	1/1/2003	Patterson Creek Preserve	120.000			Conservation Area established in 2003, as part of an innovative conservtion development package where a limited nmumber of homes are allowed within a small footprint on the property

Map num	Acquisition Year	PIN	Acquisition Date	Name	Acquired Acres	Conserved Acres	Publi Cost	Description
102	2004	484235	3/1/1996	BPA - Cle Elum	548.000		\$3,000,000	BPA Funds; Partners: Suncadia, City of Cle Elum, Yakama Nation, Fish and Wildlife, Kittitas Conservation Trust
103	2004	619434	9/3/2004	Roslyn Ridge	302.000		\$2,400,000	Suncadia, partner RIDGE, owned by City of Roslyn
104	2004	13687	9/22/2004	Lake Easton Phase II (Plum Creek Sections 10 &11)	465.000		\$737,000	
105	2004	2224099004	12/8/2003	Crown Lakes	597.000		\$4,250,000	DNR purchased through Forterra with WWRP funding; includes west-facing basin with three large alpine lakes (Moolock, Nadeau, and SMC)
106	2004	723099052	12/9/2003	Mt. Teneriffe, bus turnaround	7.000		\$180,000	DNR acquisition using WWRP funding
107	2004	2223069057	12/16/2003	Log Cabin Reach	118.000		\$1,200,000	King County acquisition via Forterra using CFT, Salmon Recovery Funding Board, and King County funds; land owner also donated several hundred thousand dollars in land value to help the trasaction; Forterra holds stewardship easement on the property but all fudns were raised by King County
108	2004	3125089001		Snoqualmie Forest		90000.0	\$22,000,000	King County purchased development rights through a conservation easement from Hancock Timber via Forterra using CFT funding
109	2004	3023079001	12/14/2004	Issaquah/Holder Creek - Rogers- Rice Property	20.000		\$250,000	King County acquisition using Salmon Recovery Funding Board funds and CFT
110	2004	1824069057	10/12/2004	Lewis Creek	8.000		\$275,000	King County Parks addition using 1989 Conservation Futures Bond; intended to be transferred to City of Issaquah after annexation
111	2004	2522079001	3/11/2004	Cedar River Section 25	640.000		\$1,920,000	Trust for Public Land aquired a full section in the Cedar River Watershed from Plum Creek Timber; Section was transferred to the US BPA then split with the majoirty transferred to the City of Seattloe Watershed
112	2005	2624109006	12/29/2004	Moore Property	120.000		\$240,000	USFS acquisition from Forterra using Middle Fork Outdoor Recreation Coalition support and funding from the Osbery Family Trust, Mountaineers Foundation, Patsy Collins revolving loan fund, and anonymous donors
113	2005	476935		Branch Creek, Salmon La Sac, Little Salmon La Sac, Kachess Ridge	2574.000		\$3,400,000	USFS acquisition using LWCF
114	2005	3024079100	6/20/2005	Second "Sisters" (Houck)	28.000		\$400,000	DNR acquisition on Tiger Mountain using WWRP funds from Trust for Public Land
115	2005	3424069257	8/25/2005	Kees	15.000		\$350,000	DNR acquisition to West Tiger NRCA using WWRP funding via Forterra
116	2005	6646000030	6/30/2005	Wall parcel/Tract D in the Park Hill Development, Overdale Neighborhood	13.000		\$0	City of Issaquah acquisition from a donation from Janet Wall (who will be the Site Steward); has Forterra conservation easement
117	2005	3024069036	11/22/2005	Cougar Mountain Precipice	10.000		\$475,000	King County acquisition via Trust for Public Land; includes 4 parcels to expand Cougar Mountain Regional Wildland Park to the north
118	2005	2525069028	2/22/2005	Patterson Creek	19.000		\$210,000	King County addition near Fall City/Carnation
119	2005	1024079005 2225079001	8/23/2005 12/18/2007	Chisholm Girl Scout River	65.000	438.0	\$109,000	King County addition near Fall City on Snoqualmie River King County holds conservation easement
121	2005	526069025	4/30/2005	Ranch Camp TDR Upper Bear Creek Conservation Area	37.000	730.0	\$1,187,040	King County Holds Conservation easement King County land acquisition using RCO - Salmon Federal Projects funding to protect 37-acres of aquatic land on more than a half mile of Bear Creek; all five sites are forested with a mix of upland and wetland habitats including mature forests and wetlands that are hydrologically connected to Bear Creek

Map num	Acquisition Year	PIN	Acquisition Date	Name	Acquired Acres	Conserved Acres	Publi Cost	Description
122	2006	551934	12/20/2006	Bullfrog	752.000		\$0	Transfer of land from DNR to WDFW
123	2006	3524089052	3/23/2006	Brendan property	10.000		\$15,000	DNR acquisition with WWRP grant; includes upper west rocky slopes of Mt. Si NRCA
124	2006	1123089031	7/17/2006	Frye	1.130		\$357,500	DNR acquired near the Middle Fork Snoqualmie River to use as overflow parking at Little Si trailhead
125	2006	1123089021	8/18/2006	Crowley	20.000		\$340,000	DNR aquired along the Mt. Si Road
126	2006	8843900405	9/22/2006	Berntsen Park	2.010		\$1,934,140	City of Issaquah acquisition using Issaquah Creek & Issaquah Creek WaterWays Program funds
127	2006	522119001	5/2/2006	Lakeside School donation to USFS	20.000		\$0	Mt. Baker-Snoqualmie Forest
128	2006	17770	12/29/2006	Swamp Lake/Amabilis Mountain	300.000		\$3,000,000	DNR acquisition purchased by Trust for Public Land and stewarded by Forterra; TPL, Forterra, and DNR joined to request grant from USFW
129	2007	124336	5/15/2007	Stampede Pass	175.000		\$975,208	USFS acquisition using LWCF via Trust for Public Land; in total 618 acres, 443 of which lie outside Greenway boundary
130	2007	3224069097	8/15/2007	M&H Issaquah	40.000		\$1,800,000	City of Issaquah owns part of Cougar Mountain - Squak Mountain Connector/Wildlife Corrifor; purchased using Parks and Open Space Bond, King County CFT Levy funds; and WWRP - Urban Wildlife Habitat Program
131	2007	3424069179	3/28/2007	Guano Acres	7.800		\$1,675,612	City of Issaquah acquisition as a part of Issaquah Creek WaterWays Program; funding from King Conservation District, CFT, WWRP Riparian Protection, and City of Issaquah Parks Bond funds
132	2007	236535	10/6/2006	Noble Creek	401.000		\$2,110,000	Forterra acquired; purchased in 2 phases totalling 401 acres
133	2007	541934	12/26/2006	Cabin Creek	446.000		\$1,361,000	Department of Fish and Wildlife transfer from Forterra; used Section 6 funding
134	2007	156436	3/30/2007	Cabin Mountain	80.000		\$249,000	Department of Fish and Wildlife transfer from Forterra; used Section 6 funding
135	2008	223079008	8/19/2008	Fiorito	7.880		\$324,500	King County acquired using Federal Highways Grant; administered by King County Roads and with the help of earmarks from Congressman Dave Reichert
136	2008	2824069029	6/4/2008	Tollë Anderson Park (595 & 625 Rainier Blvd. North)	3.900		\$2,500,000	City of Issaquah acquired using City of Issaquah Park and Open Space Bond funds (\$1M) and WWRP Local Parks (\$1M) grant; former Anderson family farmstead
137	2008	20469	9/30/2008	Big Creek	143.000		\$600,000	Forterra purchased using grant from USFWS ESA Section 6 Cooperative Endangered Species Conservation Fund; additional funding for stewardship from TCCP and Victor Woodward
138	2008	458834	12/24/2008	Tower Peak	447.740		\$295,000	USFS Okanagan-Wenatchee National Forest from Trust for Public Land acquired with LWCF funding; former Plum Creek holding
139	2008	538834	12/24/2008	Cabin Creek	477.000		\$725,000	USFS Okanagan-Wenatchee National Forest from Trust for Public Land aquired using LWCF funding; includes 477 acres in Wenatchee-Okanagan National Forest and 158 acres in Mt. Baker-Snoqualmie National Forest (a portion of which is outside the Greenway boundary.
140	2008	3223069042	6/26/2008	Cedar River Rainbow Bend Acquisition	20.400		\$5,604,536	King County WLRD acquired alongside the Cedar River in Maple Valley for floodplain restoration
141	2008	3223069091	3/5/2008	Cedar River Belmondo Reach	17.000		\$2,500,621	King County WLRD acquired an additional 13 parcels of a mobile home site adjacent to Rainbow Bend for floodplain restoration
142	2009	1023099018	2/10/2009	Kirshner	14.000		\$142,000	King County acquired parcel using King County Conservation Futures; ioncludes Granite Creek, an important tributary of the Middle Fork Snoqualmie River
143	2009	2223079002	5/19/2009	Raging River	7000.000		\$22,500,000	DNR acquired 7,000 acres from Fruit Growers (with 4,000 acres held by King County in a conservation easement) to create the Raging River State Forest with funding from State School Trust (\$18.3 M) and King County (\$3.7 M)

Map num	Acquisition Year	PIN	Acquisition Date	Name	Acquired Acres	Conserved Acres	Publi Cost	Description
144	2009	539236	5/12/2009	Swamp Lake/Amabilis Mountain - Part II	70.000		\$2,085,000	Kittitas Conservation Trust acquisition with easement by DNR with funds from USFWS Section 6 grant through DNR; this is the final 70 acres of Swamp Lake land (first 300 acres closed 23 years ago in partnership with Forterra); sold by the Monahan Family
145	2009	138135	7/23/2009	Gold Creek	546.000		\$5,000,000	Washington Department of Transportation acquired with Forterra using USFWS Section 6 funding in partnership with DNR and USFWS
146	2009	3224099018	11/20/2009	Mt. Si - Stevenson	32.000		\$1,500,000	DNR purchased for inclusion in the Mount Si Natural Resources Conservation Area (NRCA); funds came from WWRP grants awarded by RCO, Forterra assisted in purchase
147	2010	3124099012	3/5/2010	Mt. Si - Allen	10.000		\$125,000	DNR purchased final ridgetop inholding on northwest side of Mt. Teneriffe
148	2010	3324089057	n/a	Norton conservation easement		100.0		King County purchased conservation easement through transfer of development rights program
149	2010	2623079022	10/13/2010	Motzer	20.000		\$62,500	DNR acquisition from Doug McClelland
150	2010	389134	7/9/2010	Big Creek Habitat Protection	40.000		\$320,000	Forterra acquired half-mile segment of Big Creek (Yakima River tributary) surrounded by intact forest riparian habitat; transaction used funds from Forterra, Salmon Recovery Board, and US and State Departments of Fish and Wildlife
151	2010	915835	9/15/2010	Resort Creek	20.000		\$120,000	Forterra acquired
152	2010	951696	9/15/2010	Noble Creek	244.000		\$1,359,000	Forterra acquired critical endangered species habitat on the 1-90 corridor near Snoqualmie Pass in partnership with DNR, USFWS, and WA DOT
153	2010	480834	8/1/1996	Hundley Conservation Easement		431.0		Conservation easement granted to Kittitas Conservation Trust
154	2010	208735	1/6/2010	Summit at Snoqualmie donation to USFS	390.000		\$650,000	Summit at Snoqualmie donation to USFS
155	2010	2024069014	11/30/2010	Cougar Mountain Precipice - Gunn- Kissel	40.000		\$1,550,000	King County Parks & Rec acquisition using CFT, Parks Levy, 1989 Open Space Bond & WWRP
156	2010	425334	12/15/2010	TPL Jim Creek / Manastash Ridge	640.000		\$845,000	Transferred to USFS (Okanogan-Wentachee National Forest) from Trust for Public Lands which purchased the section of Manatash Ridge from Plum Creek Timber
157	2011	424069019	2/2/2011	Mary Pigott donation			\$0	Lands donated to the City of Sammamish over 15 years
158	2011	951688	3/18/2011	Keechelus Ridge	247.000		\$880,000	Forterra purchased 240 acres in March 2011
159	2011	2925079004	12/27/2010	King County Carnation Marsh	119.000		\$0	King County Parks received donation from Seattle Audubon Society; Additional 19-acre parcel received from Blanchard Trust
160	2011	3424069040	3/11/2011	Park Pointe	101.000	43.0		Acquired by the City of Issaquah.
161	2011	156835	12/7/2011	Amabilis Mountain	480.000		\$1,370,000	Forterra purchased 480 acres
162	2011	525069060	N/A	Woods Tree Farm		15.0		Forterra purchased 15 acre private forestland easement
163	2011	3223079009	4/4/2011	Taylor Mountain inholding	40.500		\$462,000	King County acquired 40.5 acrews from John & Rose Boysen Trust using CFT, PEL, and DNR funding
164	2011	823069042	5/25/2011	Cougar Mountain Additions	30.000		\$735,000	King County aquired 13-acre parcel using CFT and Parks Expansion Levy funds
165	2011	925079020	N/A	Carnation Farmlands		141.0	\$121,500	King County purchased easements of 141 acres in Carnation using CFT, Farmlands Preservation, and RCO funding
166	2011	12655	11/21/2011	Iron Horse Park Cle Elum parcel	3.700		\$125,000	State Parks acquired 3.7 acre property with funding from WWRP via RCO

Map num	Acquisition Year	PIN	Acquisition Date	Name	Acquired Acres	Conserved Acres	Publi Cost	Description
167	2011 - 2012		12/15/2011	North Creek Forest, Bothell	4.000		\$65,000	King County received 4 acres of land from Friends of North Creek Forest transation using funding from WWRP, WA State Department of Commerce, King & Snohomish Conservation Futures grants, and King County Parks Levy (31 additional acres in Snohomish County)
168	2011	806734	11/17/2011	Easton parcel	28.000		\$275,000	State Parks acquired 28 acres along Yakima River; using WWRP funding via RCO
169	2011	1824079010	12/16/2011	Canyon Creek Headwaters Natural Area	70.000		\$730,000	King County acquired 70 acres with funding from CFT and the Parks Expansion Levy
170	2011	2026069005	8/24/2011	Middle Bear Creek Natural Area	28.000		\$1,310,000	King County acquired 28 acrews with funding from CFT and the Parks Expansion Levy
171	2011	13233	6/29/2011	Thorp Yakima Riverfront	5.250		\$75,000	WDFW purchased shoreline in Thorp
172	1979- Present	3225079007	9/10/2012	King County Farmlands Preservation		5880.0		King County FarmlLands Preservation Initiative
173	2012	523069032	4/1/2012	Sunset Quarry	38.000		\$437,000	King County acquired 38 acres of Sunset Quarry thanks to Larry Philips 4 years of work
174	2012	3424089024	2/8/2012	Three Forks Natural Area	21.500		\$400,000	King County acquired for passive recreational activities
175	2012	923099016	9/19/2012	Mt. Si CCC parcels	6.000		\$35,000	DNR acquired using USDFW and Wildlife Section 6 grant
176	2012	3623079004	11/28/2012	Raging River Kerriston	150.000		\$500,000	DNR purchased from Seattle Public Utilities for inclusion in Raging River State Forest
177	2012	365334	10/12/2012	Big Creek	640.000		\$1,475,000	USFS Okanogan-Wenatchee National Forest received 640 acres from TPL using LWCF funding
178	2012	1924079004	9/26/2012	Mitchell Hill Connector Forest	9.000		\$165,000	King County acquired on of the last inholdings
179	2012	1324069038	5/29/2012	Duthie Hill Park trailhead acquisition	5.000		\$632,000	King County acquired using King County Parks CIP and RCO funding for trailhead and parking lot
180	2012	1924069020	9/4/2012	Cougar Mountain Precipice - Brunette	15.000		\$180,000	King County aquired for new trail connection
181	2012	2523069011	7/12/2012	Middle Issaquah Creek Natural Area	34.000	124.0	\$1,668,500	King County aquired using CFT, Transfer of Development Rights, King Conservation District, and King County Parks Levy funding
182	2012	2024089032	12/14/2012	Snoqualmie Valley Trail parcels	8.000		\$500,000	King County used CFT to purchase trail gap
183	2012		9/1/2012	Jubilee Farm		208.0	\$145,000	King County & PCC Farmland Trust acquired development rights for Jubilee Farm
184	2013	1323079001	5/23/2013	Canyon Creek	454.500		\$1,128,083	DNR aquired to replace trust land in Common School Trust
185	2013	1824089078	3/7/2013	Tokul Creek Forest	165.000		\$500,000	King County purchased using CFT and Parks & Open Space Levy Funds
186	2013		7/17/2013	Riverbend Park on the Cedar River	18.640		\$6,875,000	King County purchased private homes in flood prone areas to restore flood plains
187	2013		10/1/2013	Teanaway Community Forest	50272.000		\$97,000,000	DNR acquired as a result of diverse partner collaboration for request for funding
188	2013		12/1/2013	Echo Lake	105.700		\$1,810,000	DNR acquired from DNR, King County, and TPL's partnership to conserve lands around the SR 18/I-90 interchange
189	2013		12/1/2013	Manastash Property Part 1	3525.000		\$2,587,217	WDFW acquired from a transaction with The Nature Conservancy in 2 phases
190	2013	671934	12/20/2013	Cole Creek	640.000		\$1,268,000	Forterra acquired on behalf of WDFW using WSFWS Cooperative Endangered Species Conservation Fund funding

Map num	Acquisition Year	PIN	Acquisition Date	Name	Acquired Acres	Conserved Acres	Publi Cost	Description
191	2013	958256	12/23/2013	Martin	57.000		\$145,000	Forterra facilitated this transaction adjacent to the Iron Horse State Park for WA State Park with funds from the U.S. Fish and Wildlife Service's Cooperative Endangered Species Conservation Fund.
192	2013	524079002	12/18/2013	Tall Chief	191.000		\$4,540,000	King County conserved this floodplain acreage for local agriculture by buying the old golf course land with CFT.
193	2013	806734	2/15/2013	Iron Horse State Park addition	52.800		\$525,000	State Parks purchased with funds from WWRP
194	2014	623069014	1/23/2014	Cougar-Squak Corridor Addition	226.000		\$5,000,000	TPL assisted in purchase of parcels after the Issaquah Alps Trails Club's 'Save Squak' campaign
195	2014	322307-9015	2/25/2014	Taylor Mountain inholding	40.150		\$692,500	King County Purchased with help from City of Seattle
196	2014	81333	6/27/2014	Manastash Property Part 2	1280.000		\$1,413,825	The Nature Conservancy acquired and transferred to WDFW.
197	2014		11/14/2014	Sinnema Family Farm		134.0	\$320,000	King County purchased devleopment rights to conserve longtime family farm in the Snoqualmie Valley
198	2014		12/15/2014	Forests for Our Future	41507.438			The Nature Conservancy purchased 47,921 acres (some outside the Greenway) in a landmark, \$49M deal to conserve much of remaining Plum Creek checkerboard lands in Kittitas County, between Snoqualmie Pass and Cle Elum on both sides of I-90.
199	2014		12/9/2014	Keechelus Ridge	80.000		\$320,000	Forterra purchase to protect wildlife habitat near the two planned I-90 wildlife crossing structures. Funding from US F&WS grant administered by DNR.
200	2015	595234	1/30/2015	Thetis Creek & Log Creek	1507.000		\$2,381,979	TPL acquires the last two pieces of Plum Creek checkerboard in the upper Yakima Basin. These properties connect wildlife habitat in an essential North-South corridor of the Cascades, and preserves the Pacific Crest Trail corridor
201	2015	0224099001 + 9002	2/26/2015	Calligan Creek	381.000		\$490,000	An inholding abutting DNR and USFS lands, added to the newly expanded Mount Si NRCA. In public ownership, these lands can undergo necessary restoration and be open to recreation.
202	2015	2125079012	2/18/2015	Foster Farm		135.0	\$281,000	A permanent conservation easement on family farm with 1/2 mile reach of the Snoqualmie River south of Tolt confluence. Adds to connected conserved lands from Tolt MacDonald Park to Maes Lake Forest.
203	2015	052606-9042, - 9004	1/14/2015	Stevens Family Trust at Paradise Lake		10.0	\$245,000	King County used CFT and PEL funding to secure an easement on 10 acres of forestland near Paradise Lake Natural Area
204	2015	2523069108		S Tiger Mountain Access	1.800		\$110,000	DNR acquired a small edgeholding off of Tiger Mountain Road SE to access working forest land. Funded through Scientific School Trust
205	2015	3222079037	8/14/2015	Ravensdale Retreat Natural Area	7.600		\$135,000	King County used Parks Levy to purchase the County Roads' Ravensdale Pit
206	2015	1324069042	7/24/2015	Duthie Hill inholding	5.200		\$365,000	King County used Parks capital funding to purchase a private inholding in popular Duthie Hill mountain bike park
207	2015	062306-9003	7/10/2015	Cougar-Squak extension	3.700		\$140,000	King County purchased a small extension of Cougar-Squak corridor to improve connectivity.
208	2015	262506-9002	10/5/2015	Patterson Creek	122.000		\$3,025,000	King County used CFT and Parks capital funding to purchase three sections that WA DNR needed to divest. These parcels will contribute to the connectivity of the Emerald Necklace trail
209	2015	152507-9006	10/9/2015	Snoqualmie TDR - Magnochi	58.550		\$307,000	King County farmland preservation easement with TDR and CFT funding
210	2015	122506-9001	10/23/2015	Snoqualmie TDR - Rusch	27.000		\$245,000	King County farmland preservation easement with TDR and CFT funding
211	2015	292408-9002	11/24/2015	Snoqualmie Valley Regional Trail	32.190	34.1	\$1,616,000	King County purchased in fee and in easement 66 acres of the old railroad right-of-way to develop a gap in the regional trail near the old Weyerhauser mill. Funding from PEL and REET.

Map num	Acquisition Year	PIN	Acquisition Date	Name	Acquired Acres	Conserved Acres	Publi Cost	Description
212	2015	052308-9043	12/7/2015	Rattlesnake Ridge	52.250		\$454,000	TPL purchased long desired edgeholdings in Rattlesnake Mountain Scenic Area and transferred to King County Parks with PEL funding
213	2015	062206-9002	12/11/2015	Spring Lake	4.970		\$220,000	King County combined CFT and PEL funding to acquire an addition to Spring Lake/Lake Desire Park
214	2015	142407-9090	12/14/2015	Twin River Flood Buyout	22.070		\$3,200,000	At the confluence of the Raging and the Snoqualmie Rivers at Fall City, this floodplain parcel was purchased with funding from DOE, FCD, and RCO
215	2015	202309-9001	12/14/2015	Gateway to the Middle Fork	80.070		\$700,000	DNR purchased fee and King County purchased easement (\$700K) of important parcel at entrance to Middle Fork Snoqualmie Valley adjacent to Mailbox trailhead.
216	2015	242607-9002	12/31/2015	Stossel Creek	154.000		\$250,000	Seattle City Light purchased four parcels on Stossel Creek
217	2015	7989800012	10/9/2015	Skyway	10.990		\$450,000	King County WLRD purchased four forested parcels with a creek just south of the Seattle city limits.
218	2016	558834	4/8/2016	Forest for our Future: Cabin Creek PCT		-	\$1,100,000	TNC sold two sections, 1,164 acres, to USFS. Visible from PCT and in the headwaters of Cabin Creek. \$1.1 million from LWCF.
219	2016	302407-9003	7/29/2016	Preston Ridge Transfer		-	\$826,000	King County DNRP acquired through transfer from WA DNR through the Trust Land Transfer (TLT) program.
220	2016	082306-9052	3/14/2016	South Cougar- Squak Corridor	5.600		\$890,000	KC, with Parks Levy funding, expanded the Cougar-Squak Corridor to the south with the acquisition of this forested parcel at the edge of a development
221	2016	2423099017	11/14/2016	Zorro Ridge	20.000			Forterra purchased and transferred a ridge-top parcel that a private landowner had built a cabin on.
222	2016	52553-0960	12/19/2016	East Lake Sammamish Overlook	46.000		\$500,000	TPL purchased a parcel adjacent to Lake Sammamish State Park, which was sold to the City of Issaquah
223	2016	172407-9032	12/20/2016	Mitchell Hill Connection - DNR	31.000		\$595,000	DNR acquired parcel through partnership with King County (which received conservation easement) using funding from CFT Parks Levy Funds for the easement and the DNR parcel purchased in fee
224	2016	182407-9016	12/20/2016	Mitchell Hill Connection - King Co	47.000		\$1,040,000	King County purchased two parcels in fee with Parks Levy funding
225	2016	242609-9001	12/29/2016	Titicaed Creek	156.000		\$816,000	Forterra purchased old growth forest from Cugini Land and Timber company
226	2016	122409-9011	12/29/2016	Blethen Lake	220.000		\$895,000	Forterra facilitated transaction to expand Mt Si Natural Resources Conservation Area
227	2016	292406-9011	12/9/2016	Cougar Precipice addition	2.500		\$99,000	King County purchased for potential new trail corridor
228	2017	012209-9001	1/10/2017	South Fork River Mile 16	45.000		\$310,000	DNR aquired riparian habitat through WWRP grant
229	2017	252506-9017	3/3/2017	Soaring Eagle Addition	120.000		\$1,917,858	TDR helps conserve connection in Emerald Necklace
230	2017	082308-9014	3/24/2017	Tennant Trailhead Park	32.000		\$1,750,000	City of North Bend pooled resources with Si View Metropolitan Park District and King County to acquire this site
231	2017	526059032	1/17/2017	Final North Creek Forest parcel	8.230		\$1,250,000	This last remaining addition makes the 63-acre North Creek Forest whole. Bothell's newest and largest park was 17 years in the making and will provide a future site for outdoor education.
232	2017	1549500300	5/5/2017	Cherry Gardens	5.500		\$190,000	This DNR acquisition prevents development in an area that serves as a major access point to the Marckworth Forest.
233	2017	823089006	11/27/2017	North Rattlesnake Mtn Scenic Area	56.000		\$1,578,000	King County acquired long time conservation target
234	2017	823089024	6/30/2017	Tollgate South Edge	6.170		\$25,000	King County acquired forested parcel buffers conserved swath of lands from Raging River to Snoqualmie Forest
235	2017	3224069015	6/20/2017	Harris Mine	23.200		\$510,400	King County acquired long time conservation target
236	2017	885536	6/30/2017	Teanaway Family Farm	37.000		\$1,900,000	WDFW aquired a farm property using complex water and property rights deal with funding from Kittitas County and DFW

Map num	Acquisition Year	PIN	Acquisition Date	Name	Acquired Acres	Conserved Acres	Publi Cost	Description
237	2017	302306-9153	1/30/2017	Wetland 14 Natural Area	15.300		\$643,500	This addition to the Wetland 14 Natural Area connects the wetland to the McGarvey Park Open Space.
238	2017	2526069005	2/2/2017	Winkelman Revetment Repair	53.000		\$925,000	The King County Flood Control district purchased this long bend in the Snoqualmie River that previously had a farmland easement.
239	2017	1724079011	3/31/2017	Mitchell Hill Connector	10.000		\$270,000	Another link to widen the connection between the King County Mitchell Hill Connector Forest and WA DNR lands
240	2017	2526069015	4/5/2017	Local Roots Farm easement	80.210		\$395,000	Local Roots Farm used the Transfer of Development Rights program to conserve their working farmland.
241	2017	2925079040	5/19/2017	Changing Seasons Farm easement	19.100		\$123,500	Changing Seasons Farm used the Transfer of Development Rights program to conserve their working farmland.
242	2017	526333	7/31/2017	Legoman acquisition	1580.000		\$1,765,000	DFW conserved two and half sections of elk migration corridor in the LT Murray
243	2017	2424079012	11/28/2017	Quadrant Snoqualmie Donation	176.500		\$0	Quadrant Homes donated four parcels on the north slope of Snoqualmie Ridge, surrounding the Preston-Snoqualmie Trail.
244	2017	252506-9090	12/13/2017	Soaring Eagle Addition Phase 2	30.000			Originally purchased by TPL, leased by King County for trail development before public purchase.
245	2018	092407-9002	1/12/2018	Snoqualmie Valley Farmland		209.0	\$680,000	Farmland preservation through the TDR program. Adjacent to Fall City Natural Area.
246	2018	042407-9033	3/28/2018	Snoqualmie Riparian	3.960		\$110,000	Riparian parcel next to Snoqualmie River conserved with Flood Control District funding
247	2018	511140-0145	3/30/2018	Cedar River	2.140		\$594,000	Cedar River floodplain
248	2018	152407-9034	3/30/2018	Twin Rivers Residence (Phase I)	1.850		\$1,180,000	Floodplain site near the confluence of the Raging and Snoqualmie rivers
249	2018	823089050	9/10/2018	North Rattlesnake Mtn Scenic Area	24.280	472.6	\$850,000	DNR purchased in fee
250	2018	2124069136	8/24/2018	Lakeside Industries Donation	5.320		\$0	Donated to State Parks by local construction contractor Lakeside Industries
251	2018	223059001	12/12/2018	De Leo Farm	109.000		\$2,500,000	
252	2019	923099019	1/1/2019	elzer/Carlson prope	6.730		\$55,000	Purchased by Katie Woolsey DNR in the Middle Fork
253	2019	923099017	1/1/2019	Wiseman property	2.220		\$30,000	Purchased by Katie Woolsey DNR in the Middle Fork
254	2019	2024069017	6/1/2019	ERGSMA WILLIAM	45.000		\$11,000,000	7 parcels purchased through the help of TPL, City of Issaquah and King County, creating a connection between the Issaquah Transit Center to Cougar Mountain trails
255	2019	1424099001	3/14/2019	Mount Si NRCA	240.000		\$764,000	Adding 240 acres to Mount Si NRCA, purchase in fee by DNR with Section 6 funds
256	2019	1424099007	6/26/2019	lancock Creek (wes	40.000		\$749,629	
257	2019	21-13-29000-000	9/12/2019	Amabilis Mountain	80.000		\$320,000	DNR & USFW
258	2019	1523089124	8/1/2019	South Fork Landing	36.000		\$655,472	Si View Metropolitan Parks District purchased using King County Parks Levy and Si View Parks bond funds
259	2019	2224079033	12/11/2019	AGING RIVER QUAR	25.830		\$4,700,000	King County bought out TPL for inclusion in Raging River Natural Area
260		3281300340	1/29/2019	Hailstone	0.600		400,000	DNR aquired using funding from WA RCO & WA Recreation & Conservation Funding Board
261	2020	3281300350	4/15/2020	Property at High Po	1.200		\$130,000	Property was purchased by TPL and donated to DNR
262	2020	2623089149	1/29/2020	Edgewick	7.080		\$335,996	Si View Metropolitan Parks District acquired for access to Snoqualmie Valley Trail
263	2020	20-12-01000-000	7/31/2020	Pacific Crest Trail, Stampede Pass (TNC)		966	\$1,560,000	TNC transferred 966 acres in July 2020 to the Okanogan-Wenatchee National Forest as part of their continued effort to conserve lands in the Central Cascades Forest through public ownership by the Forest Service in the uplands, a new community forest closer to communities
264	2021	336333	12/31/2021	WDFW "Brain" Acquisition	318.000		??	WDFW acquired parcel in LT Murray

Map num	Acquisition Year	PIN	Acquisition Date	Name	Acquired Acres	Conserved Acres	Publi Cost	Description
265	2021	1324079020	10/1/2021	Fall City, Snoqualmie Valley Trail	20.000		\$460,000	King County acquired
266	2021	1023089099	12/15/2020	Little Si Natural Area	0.310		\$380,000	King County acquired for connectivity between Mt Si NRCA and the river
267	2021	2924089032	1/25/2021	Three Forks Park	5.000		\$220,000	King County acquired 5 acres
268	2021	823089031	10/31/2021	Rattlesnake Mountain Scenic Area	0.380		\$50,000	King Cocunty acquried to allow trail connections on public land
269	2021	724079009		Cleaveland Memorial Forest Consservation Easement	0.000	99	\$1,400,000	Seattle Public Schools purchased easement; King County ma develop for multi-use trails
270	2021	2525069095		Soaring Eagle additions	20.000			King County acquired to support Emerald Necklace concept
271	2021	1023079028	8/11/2021	Raging River left bank	1.930		\$73,700	King County acquired
272	2021	1023079036	7/13/2021	Raging River Upper Preston	3.600		\$815,000	King County acquired
273	2021	2925079026	7/30/2021	Carnation Marsh Natural Area	11.500		\$55,000	King County acquired
274	2021	2725079055	1/26/2021	Griffin Creek Natural Area	2.700		\$360,000	King County acquired
					234590.308	99439.180	507815912.490	
					Acquired Acres	Conserved Acres	PublicCost	